

VAUGHAN INDUSTRIAL MAIL # AIR * GROUND

BUILD TO SUIT OPPORTUNITY | Q3 2026

UP TO 1.1 MILLION SQ. FT.

Contact Us for More Information:

Kyle Hanna*

Vice Chairman 416 798 6255 kyle.hanna@cbre.com

Fraser McKenna*

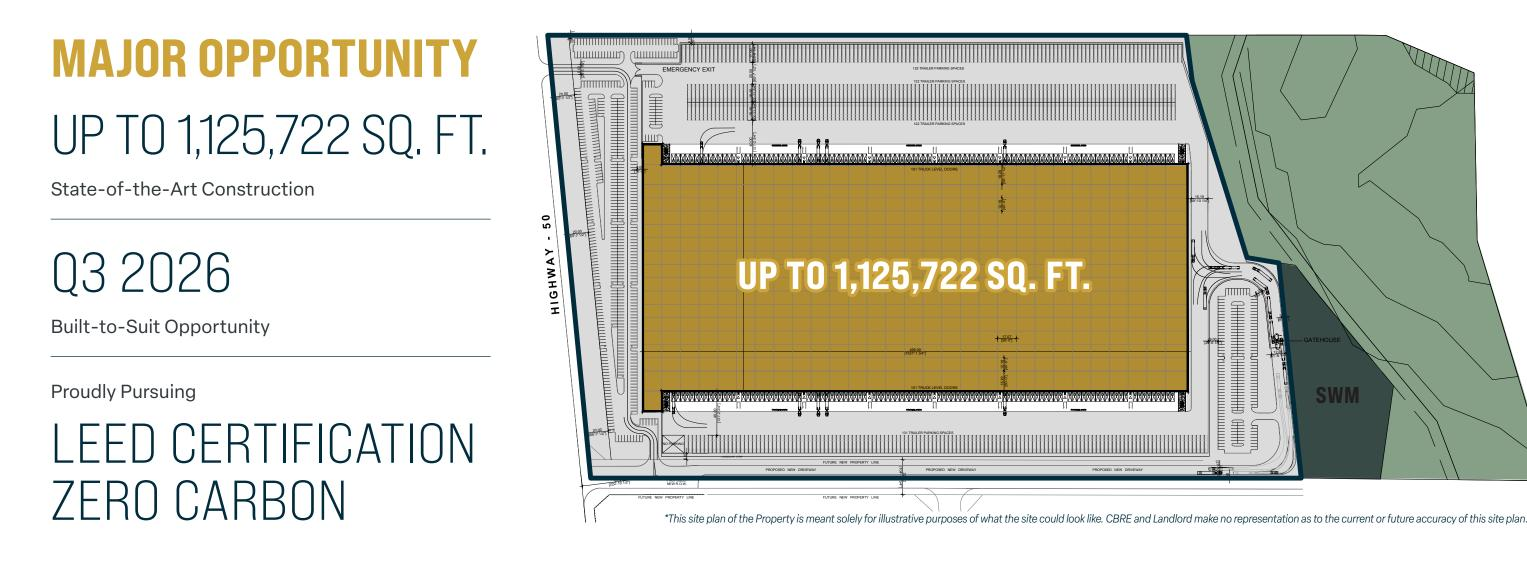
Vice Chairman 416 798 6275 fraser.mckenna@cbre.com





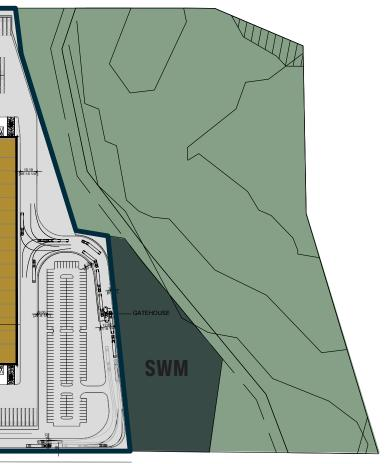
RAIL + AIR + GROUND

1. A.



SPECIFICATIONS

SHIPPING	202 Truck Level Doors 14 Drive-in Doors	BAY SIZES	56' width × 40' depth 60' Staging Bay	Vaughan Industrial Major50 (10223 Highway 50, Vaughan) o for a tenant to grow and develop within the Vaughan E significant goods movement infrastructure in Vaughan's w
CLEAR HEIGHT	40'	PARKING	500 Trailer Parking Stalls 714 Car Parking Stalls	Situated at the intersection of Major Mackenzie Drive and H located at the gateway of Highway 427, offering excellent close proximity to Downtown Toronto and Pearson Interna




offers a unique size in the market and the opportunity Enterprise Zone (VEZ) - a vast business area with west end.

d Highway 50 in Vaughan, the Property is conveniently nt access to the rest of the 400-series highways, and national Airport for easy distribution.

VAUGHAN ENTERPRISE ZONE: RAIL + AIR + GROUND

The Vaughan Enterprise Zone is a premiere destination that spans across several business parks.



CPKC VAUGHAN INTERMODAL

2 Minutes to CPKC Vaughan Intermodal

- #1 largest intermodal terminal in Canada!
- First and only transnational rail network in North America.
- 1,800 containers per day (more than 600,000 containers annually) are handled at the facility.
- 1,600 to 2,100 trucks pass through the yard everyday.
- Intermodal offers immediate access to Highway 427 via two interchanges at Rutherford Road to the south and Major Mackenzie Drive to the north.

PEARSON INTERNATIONAL AIRPORT

Canada's largest and busiest airport

- Travel time from the VEZ to Pearson International Airport, Canada's busiest passenger and cargo airport, is 10 minutes.
- Approximately 50% of all the international air cargo in Canada is handled by the airport.
- Pearson Airport is the second-busiest airport in North America for international passengers.

INFRASTRUCTURE IMPROVEMENTS Newly completed interchanges & future road expansion

- Mackenzie Drive.



The 427 Expansion Complete! Accessibility to Major50 has been enhanced by the recently completed Highway 427 expansion with full interchanges at Langstaff Road, Rutherford Road and Major

Coleraine Drive Bypass: The expansion of Coleraine Drive to a 4-lane truck arterial will continue south from Mayfield Road directly into the Highway 427 and Major Mackenzie Drive interchange.

VAUGHAN, ONTARIO A MAJOR LOGISTICS, WAREHOUSING **& MANUFACTURING CENTER**

Located in York Region, Vaughan is part of Canada's largest independent automotive parts and electronics manufacturing cluster. Automotive manufacturing and sales are supported by one of the fastest-growing municipalities in Ontario, attracting tens of thousands of new residents annually – three-quarters of whom have university educations.

Transportation and warehousing sector is thriving in Vaughan. As one of the largest transportation hubs in Ontario, this sector plays a crucial role in moving shipments all over North America.

Vaughan Highlights

3.9M+ Labour force within a one-hour drive

25,000

New residents attracted to York Region - the fastest growing municipality in Ontario

Largest municipality in the Greater Toronto Area (GTA) for large businesses (500+ employees)



Largest business centre in the GTA by number of businesses.

MAJOR LOGISTICS THOROUGHFARE & CONNECTIVITY

A growing and energetic industrial community strategically connected to a robust and highly skilled labour force and a variety of highways that reach every corner of the Greater Toronto Area and beyond.

Highway Access

Highway 427	Highway 407	Highway 401	
2 km / 4 min	11 km / 8 min	22 km / 16 min	
Highway 400	Highway 410	Highway 404	
19 km / 14 min	22 km / 15 min	23 km / 23 min	

Transit



···O···

Go Bus Bolton Route 37

Nearest Bus Stop: 1 Minute Drive / 17 Minute Walk Connects to Toronto Union Station

Bolton Transit Line / Stops

Nearest Bus Stop: 1 Minute Drive / 17 Minute Walk

This local transit line includes 39 new bus stops along the route with service running during peak commute hours

Drive Times

CPKC Vaughan Intermodal	CN Brampton Yard	Pearson Airport
1 km / 2 min	16 km / 12 min	19 km / 12 min
Downtown Toronto 45 km / 35 min	Vaughan Metropolitan Centre 22 km / 16 min	U.S. Border 145 km / 1 hr 30 min





MAJOR LABOUR FORCE

Vaughan Demographics

331,504

Population

40.8 Yrs

Median Age

Demographics by Radius

10 km

327,143 Population

267,047 Labour Force

37.5 Yrs Median Age



Labour Force

64.3%

Employment Rate

20 km

1.5 Million Population

1.3 Million Labour Force

38.3 Yrs Median Age

30 km

4.1 Million Population

3.5 Million Labour Force

39.4 Yrs Median Age

CORPORATE NEIGHBOURS & NEARBY AMENITIES VAUGHAN INDUSTRIAL pet valu **CPKC** Vaughan Intermodal CPKC RuthardordRoad PETROCANADA Serta Simmons Bedding DYNAMIC LangstaffRoad Esso \bullet PIZZO PIZZO PIZZA NOVA 🛞 Tim Hortons Bank FRESHCO anatolia Children Jobey: CONAIR NOVATECH > U DASS METAL STUDS •

Citobwey 7

 \bigcirc


HWY 427

Bolton Transit Stop









YOUR TRUSTED PARTNERS



Crestpoint Real Estate Investments Ltd. is a commercial real estate and mortgage investment manager dedicated to providing investors with direct access to a diversified portfolio of commercial real estate assets. Crestpoint's current portfolio has a market value in excess of \$9.7 billion and is comprised of over 36 million square feet of commercial properties. President & CEO Kevin Leon, Executive Vice President & COO Colin MacKellar and the rest of the Crestpoint team bring over 30 years of transaction and asset management experience and a significant presence within the Canadian commercial real estate community to Crestpoint.

Crestpoint is part of the Connor, Clark & Lunn Financial Group, a multi-boutique asset management company that provides investment management products and services to institutional and high net-worth clients. With offices across Canada and in Chicago, London, and Gurugram, India, Connor, Clark & Lunn Financial Group and its affiliates are collectively responsible for the management of more than \$100 billion in assets.

CBRE

CBRE Limited is the world's most recognized commercial real estate services brand, we represent 90 of the Fortune 100.

Our global marketing platform helps maximize exposure and unlock value for our clients. Developing solutions for a broad range of clients has been at the forefront of our business and our expertise is unmatched. Our team of the top industrial market experts in Canada is on standby to assist you in navigating all aspects of your most important business decisions in the local market and beyond.

crestpoint.cclgroup.com

cbre.ca

VAUGHAN INDUSTRIAL MAJOR50 RAIL 🛄 + AIR 🌭 + GROUND 🎜

Contact Us for More Information:

Kyle Hanna*

Vice Chairman 416 798 6255 kyle.hanna@cbre.com

Fraser McKenna* Vice Chairman 416 798 6275 fraser.mckenna@cbre.com

CBRE LIMITED. REAL ESTATE BROKERAGE | 5935 AIRPORT ROAD. SUITE 700 | MISSISSAUGA, ON L4V 1W5 | T 416 674 7900 | F 416 674 6575 | WWW.CBRE.CA

This disclaimer shall apply to CBRE Limited, Real Estate Brokerage, and to all other divisions of the Corporation; to include all employees and independent contractors ("CBRE"). The information any projections, images, opinions, assumptions and estimates obtained from third parties (the "Information") has not been verified by CBRE, and CBRE does not represent, warrant or guarantee the accuracy, correctness and completeness of the Information. CBRE does not accept or assume any responsibility or liability, direct or consequential, for the Information or the recipient's reliance upon the Information any responsibility or liability, direct or consequential, for the Information may change and any property described in the Information may be withdrawn from the market at any time without notice or obligation to the recipient from CBRE. CBRE and the CBRE logo are the service marks of CBRE Limited and/or its affiliated or related companies in other countries. All other marks displayed on this document are the property of their respective owners. All Rights Reserved. Mapping Sources: Canadian Mapping Services canadamapping@cbre.com; DMTI Spatial, Environics Analytics, Microsoft Bing, Google Earth.

No warranty or representation, expressed or implied, is made as to the accuracy of the information contained herein, and same is submitted subject to error and omissions.



CBRE